TOWN OF LADYSMITH

2017 COMMUNITY PROFILE Working together to build our future!

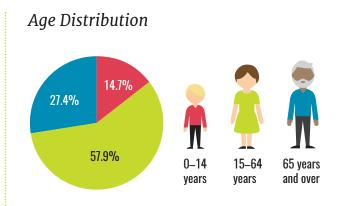
DEMOGRAPHICS

Population & Age





From 2011 to 2016 the population in Ladysmith grew by **7.8%**



Households

Ladysmith has 2,540 SINGLE DETACHED HOUSES, 945 ATTACHED DWELLINGS, and **225** MOBILE DWELLINGS

₽

Ladysmith has an average of 2.3 people

PER HOUSEHOLD

+

+

#

Ð



QUALITY OF LIFE

Weather & Land



Ladysmith enjoys 295 days of BRIGHT SUNSHINE per year and has 65 days of RAIN





Ladysmith's LAND AREA is 1,200 hectares



Ladysmith enjoys 26 kilometres of TRAILS and 110 hectares (272 acres) of PARKLAND

Education



Over 60% of Ladysmith's population aged 25-64 years has a POST-SECONDARY DIPLOMA, DEGREE OR CERTIFICATE

Ladysmith has small friendly schools.

	GRADES
242	(K-3)
295	(4-7)
565	(8-12)
303	(K-7) (offers French Immersion)
	295 565

*Sept 2016 – June 2017



(Sources: Statistics Canada, Environment Canada, VIREB and The Canadian Real Estate Association)

A VIBRANT ECONOMY

Business & Housing




of actively used

INDUSTRIAL LAND



In 2016 Ladysmith had 483 active BUSINESS LICENCES

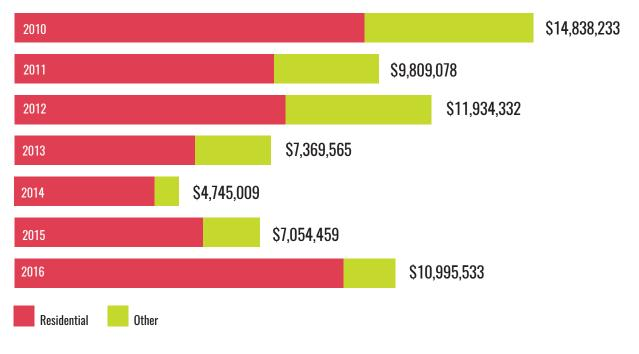


Ladysmith Business Sectors 2016

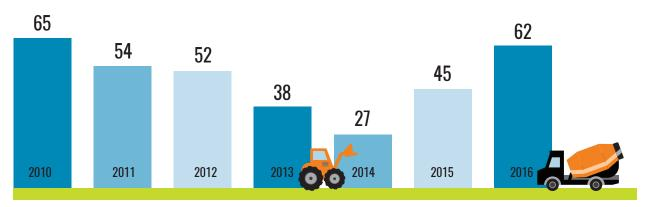


(Information about each business category can be found at statcan.gc.ca)

Building Permit Values 2010 – 2016



Number of new dwelling units constructed in Ladysmith each year.



Town of Ladysmith Development Services Department 132C Roberts Street P.O. Box 220, Ladysmith, British Columbia, V9G 1A2 ladysmith.ca | (250) 245-6415



This paper contains 100% post-consumer waste.

at the search

100

