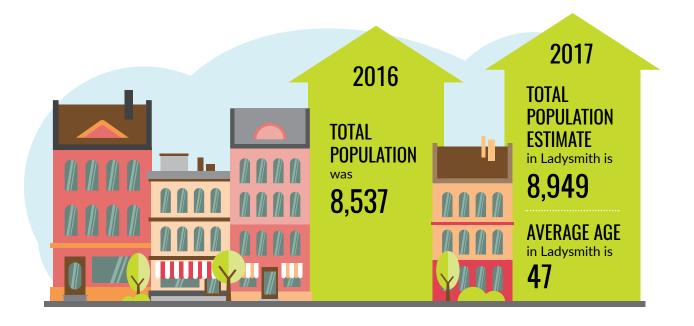


DEMOGRAPHICS

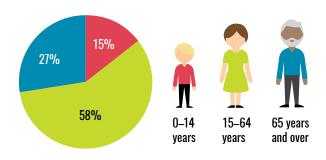
Population & Age





From 2011 to 2016 the population in Ladysmith grew by **7.8%**

Age Distribution



Households

Ladysmith has

2,540 SINGLE DETACHED HOUSES,945 ATTACHED DWELLINGS, and225 MOBILE DWELLINGS



Ladysmith has an average of

2.3 people PER HOUSEHOLD



Location Ladysmith is **CONVENIENTLY** LOCATED 88 km to Victoria and 23 km to Nanaimo British Columbia **CANADA** Nanaimo 🕈



(Source: BC Stats, Statistics Canada)

QUALITY OF LIFE


Weather & Land



Ladysmith enjoys

295 days of BRIGHT SUNSHINE per year and has

65 days of RAIN



Average **TEMPERATURE** in January is

3.5 °C and in July is

18.1 °C



Ladysmith's LAND AREA is 1,200 hectares



Ladysmith enjoys

26 kilometres of TRAILS and 110 hectares (272 acres) of PARKLAND

Education

Ladysmith has small friendly schools.



Over 60%

of Ladysmith's population aged 25-64 years has a POST-SECONDARY DIPLOMA, DEGREE OR CERTIFICATE

SCHOOL	STUDENTS*	GRADES
Ladysmith Primary School	254	(K-3)
Ladysmith Intermediate School	287	(4-7)
Ladysmith Secondary School	570	(8-12)
École North Oyster Elementary	331	(K-7) (offers French Immersion)

\$1,564,300

*Sept 2017 - June 2018

Housing Prices

2017 Average Sale Price for Residential Property

\$859,871

\$432,442 \$454,533 \$518,449

Ladysmith Cowichan Valley Nanaimo Victoria Vancouver

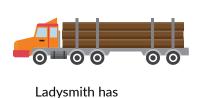
Income



MEDIAN HOUSEHOLD INCOME is \$67,674

A VIBRANT ECONOMY

Business & Housing



60 hectares of actively used

INDUSTRIAL LAND



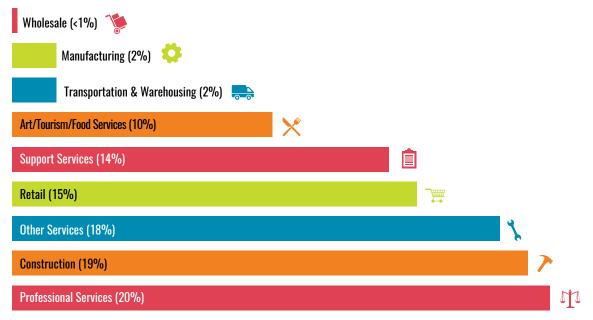
In 2017 Ladysmith had

488 active BUSINESS LICENCES



80.5% of Ladysmith households OWN THEIR HOMES

Ladysmith Business Sectors 2016



(Information about each business category can be found at statcan.gc.ca)

Building Permit Values 2011 – 2017

